Introducing Wyoming's Energy Resources

Kate Kniss, Andrea Hayden, Sonja Browe Albany County School District #1

OVERVIEW: This lesson is intended for  $3_{rd} - 6_{th}$  grade students. This lesson is an introduction to the overall study of energy resources. In the lesson students will do an open sort of various images then will define each category, those categories being the energy resources of Wyoming.

CONNECTION TO THE CURRICULUM: Social Studies (Economy, Geography)

CONNECTION TO THE NATIONAL STANDARDS: Standard 1: How to Use Maps and Other Geographic Representations, Tools, and Technologies to Acquire, Process, and Report Information From a Spatial Perspective Standard 11: The Patterns and Networks of Economic Interdependence on Earth's Surface

CONNECTION TO THE STATE STANDARDS:

SS4.3.1 Students describe the importance of major resources, industries, and economic development of the local community and Wyoming.

SS4.5.1 Students use physical maps, political maps, and globes to identify locations using scale, cardinal and intermediate direction, legends, keys, and symbols.

SS4.5.4 Students describe relationships among people and places, and

the environmental context in which they take place.

TIME: This lesson will take approximately one 60 min. class period.

MATERIALS REQUIRED: Photos depicting various aspects of each of the state's major energy resources (oil, natural gas, coal, wind, water) and other energy resources that will be discussed during the unit (uranium, solar). \*\*SEE ATTACHED IMAGES.\*\* These should be mixed together, not sorted by resource as below. 12 foot by 12 foot Wyoming floor map

OBJECTIVES: Through this lesson students will:

1. Identify the energy resources that will be explored throughout the unit

2. Identify major attributes of each resource

3. Begin to associate these resources with different regions of the state.

#### GEOGRAPHIC SKILLS:

- Organizing Geographic Information
- Asking Geographic Questions

#### SUGGESTED PROCEDURE

OPENING: To introduce the activity, each student will be given a picture (students may be given more than one picture if you do not have enough students in the class for each picture to be represented). Students will be asked to place their pictures on the table in designated columns at the front of the classroom. These columns should be unlabeled, requiring students to consider connections to other pictures that other students have placed.

#### DEVELOPMENT/PROCEDURE:

1. Once all of the pictures have been placed, the students should be asked to identify what the pictures in each column have in commonthis will be the label of each category. The teacher already knows that the columns will be labeled based on the energy resources of the state, so this discussion may require some guiding questioning by the teacher to ensure that each category is accurately defined. For example, "what do you notice about the people in the pictures? Are they dressed similarly? What tools or resources are in the pictures? What are those tools used for? Is there any text? What places in Wyoming are mentioned?"

2. The students will then be asked to examine the pictures in each category more carefully, using the photos to make inferences about each industry. These inferences should include how long the industry has been around, how it is transported, complexity of refinement, whether it takes a small or large amount of land to harvest, and the place where it has the strongest foothold in the state. This can be accomplished through an interactive writing process, or by having small groups of students work on just one industry carefully studying the pictures of that industry. (Interactive writing guide can be found in the resources section).

3. The inferences made about each category of photos should be recorded on the map icons sheets so that they can serve as an anchor for future discussions.

4. After labeling each of the energy resources represented, students are asked to focus on the locations where resources are found within the state. Using the attached industry icons, students indicate each primary location on the state map. The location will be refined and broadened to include more areas where the resource is found as students delve more deeply into the resources and their development in the state. The "clues" provided for each industry refer to a specific town in Wyoming.

This is the information that students should use to initially place their descriptions of each resource on the map. This will avoid students arbitrarily placing the icons on the map, but will allow for future discussions about the actual geographic locations of the mines, turbines, etc, how the communities they initially mapped are impacted, and how the resources impact the development of new or rejuvenation of old communities.

CLOSING or CONCLUDING THE LESSON: To conclude the lesson students will gather together to discuss their observations about where the resources are found, and whether there were resources that aren't on the map. Students should be told that this is the beginning of their study of energy resources in Wyoming and that they will continue to learn about places where energy resources can be found in Wyoming and how they impact our state.


ASSESSMENT OF STUDENT LEARNING: Once students have finished mapping the state's energy resources they will be asked to summarize their discussions from the day, providing a description of each industry based on their photo analysis and inferences. Students will also be asked to indicate the primary location of the development of this resource and questions that they now have about each industry. \*\*SEE ATTACHED WORKSHEET\*\*

EXTENDING THE LESSON: To extend the lesson students may be asked to create additional images to include in each resource category or to create images to represent resources not included in the original sort (i.e. trona).

RESOURCES: http://www.stanswartz.com/IAW%20excerpt.pdf

Coal Images













-----



1633709 www.fotosearch.com

Natural Gas Images











#### Wyoming Outdoor Council

dis fair III fairs Laper of Mills 147 Alt 1997

> Mr. Keller Roudder REM Finelish Fuhl Office NPS Fasture Car Development Project P O: Ten 768 Fasture, WY 82941

April 2, 2011

#### Re: Scoping Comments for the Normally Pressared Lance Natural Com-Development Project

Dur M. Rastiler

Plane accept these scoping community from the Wyoning Oradour Council, Ground Yollowstone Coulition, and The Witherners Society segarcing the shows referenced propert (increasing the "NPL Propert").

Air Quality.

An quality insum in the Upper Grain River Vallay are a dominant concern relative to this project. There are a least two respin concerns, some pollution and impacts to variability is nearby Cham I areas. In our vider this project security to particular if it will contribute to continued valuation of the source before National Applicant Ap Quality Dismitsel (NANQS), or C it will lead to impairment of visibility on Cham I areas.


We will not believe these commutes with a detailed series of the extense problems in the Upper Grane Riner Yieley. BUM is well searce of the extense by high recent levels being membrand in this area, levels well in excess of the Educe scores NAAQS, which is 15 period per billion scores (ppt). This area is primely to be designated in membraneous with the Educe scores NAAQS. The Store of Wysering has reconserveded membraneous designation to the Energy contrast Primetries Agency (EFA). Memory, this memory the EDA will very likely establish a new Educe primery standard will black be net in the range of 600 Ni ppt and the secondary standard will black be net in the range of 600 Ni ppt and the secondary standard will black be net in the range of 600 Ni ppt and the secondary standard will black be net in the range of 600 Ni ppt and the secondary standard will black be a second leng arrange level of N H part per million bases, with the propose of protecting registeries, respectively in Chen I area. Thus, the constrainment states of the area will black become a new descentest encoders. We will track us a few explorations of the actions descent problems that plaque this area.

BLM is not percented to authorize a project that will lead to the violation of Chain Air Air exectants. The Chain Air Air provides, "Jolinch department, approx, and instrumentality of the executive, legislative, and judicial boundars of the Federal

Working to protect public lands and examine some that

### Wind Images







Wind Speed (mph)







Home / Neva / State and Regional Neva / State and Regional Neva

#### Opponents of Glenrock wind farms to sue Wyoming Industrial Siting Council

Story Discussion

Font Size:

By JEREWY FUGLEBERG Star-Inbune energy reporter | Posted: Wednesday, June 15, 2011 3:30 am

2 retreet CRecommend E 2e the first of your friends to recommend this.

A landowner group opposed to two wind farms planned for south of Gienrock will take the state board that approved the wind energy project permit to court.

The industrial Siting Council, a state board that must sign off on large wind energy projects, approved the farms known together as the Pioneer Wind Project by a 4-3 vote Monday.

Wasatch Wind of Park City, Utah, is the developer of the 62-turbine, 100-megawatt project planned for two sites along Normon Canyon Road.

The Northern Laramie Range Alliance, or NRLA, a vocal group of nearby landowners and others opposed to the project, announced its plans for the lawsuit Tuesday.

"We are disappointed with the decision of the industrial Siting Council, as we believe Wasatch Wind did not meet the statuatory requirements, and we look forward to judicial review of the decision," the alilance said in a media release.

The council approved a permit for the wind energy project that is good for two years. But it added a number of conditions to the permit including an \$18.8 million bond from Wesatch Wind, insisting on special radar-controlled lights and requiring the company work with nearby landowners to reduce the audio and visial impacts of the tail, white wind turbines.

The council members expressed concern about the financial aspects of the project, particularly the deteriorating credit rating of California-based Edison Mission Energy, which has an agreement with Wasatch to build and operate the wind project.

To counter those concerns, the council required that Wasatch must show it and its partners are financially capable of building, operating and taking down the wind farms prior to beginning construction.

The Wyoming Department of Environmental Quality's industrial Siting Division, of which the industrial Siting Council is a part, wouldn't comment on the Northern Laramie Range Alilance's announcement since it involves pending litigation.


But Wasatch Wind, which now has both county and state approval to move forward with its \$180 million to \$200 million project, struck an upbeat note after the council decision and again after the alilance announcement on Tuesday.

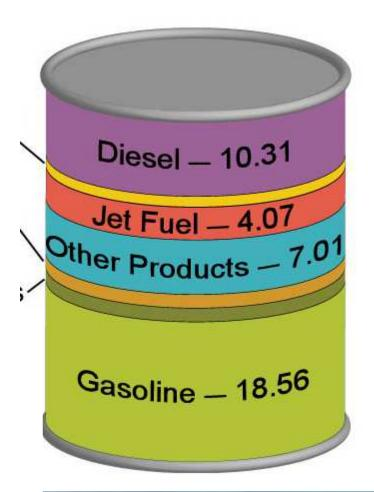
"The NLRA's continued opposition to the projects is not a surprise," said Michelle Stevens, spokeswoman for Wasatch Wind. "But Wyoming's Industrial Siting Division as well as a majority of the Industrial Siting Council agree that we have met the requirements of the law. Therefore we are confident that the projects will continue to move forward."

The Northern Laramie Range Alilance is also in the midst of a battle with the Converse County Commission in district court over the commissioner's 4-1 decision on May 10 to grant a permit for the wind energy project.

It's likely the aliance will wait to file a lawsuit against the industrial Siting Council until the council releases the text of its decision. That written decision is due on July 28, or 45 days after the council's vote on Monday.

Reach Jeremy Fugleberg at 10-100 sor-200-00230 or jeremy.fugleberg@trib.com. Read his blog at http://trib.com/news/opinion/blogs/boom/ and follow him on Twitter: @jerenegy.





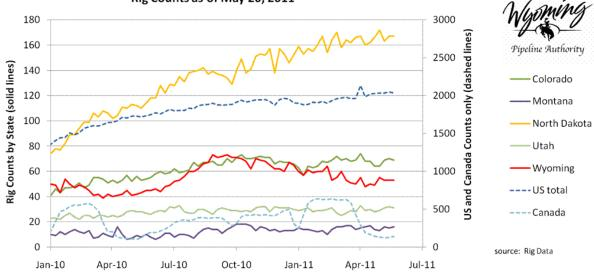















#### Water Images



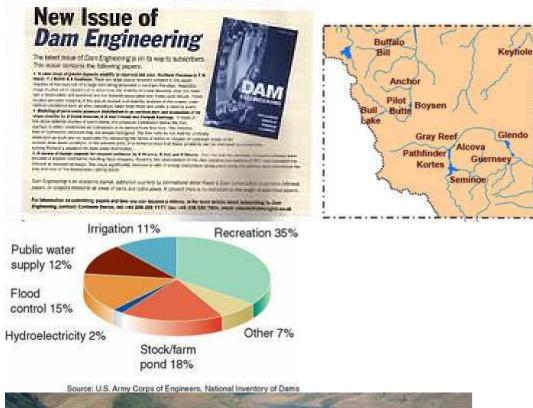


New Water Power Generator Floats on Stream Surface




**F**RANK L. GAEDE is credited by engineers with an invention that may revolutionize the water power industry. Power is generated by flowing rather than falling water. The mechanism is an endless chain of troughs or buckets propelled by the current of the stream and operating generators in sections of the floating power house.

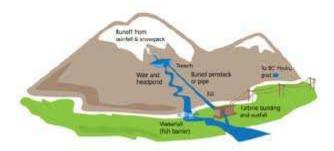
Frank L. Gaede with a model of his generator.








\*Feasible generation potential of projects compared to the total annual mean power



### Uranium Images





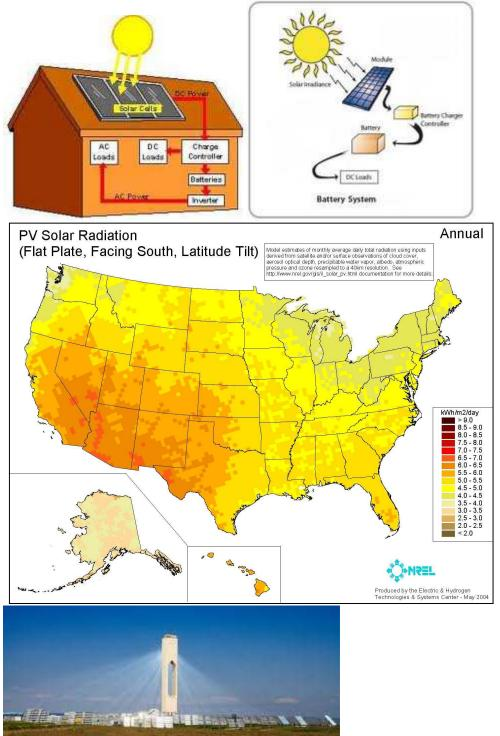
2

## MAJOR SOURCES OF URANIUM

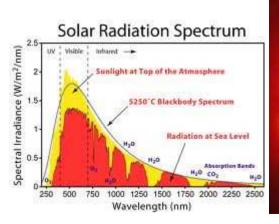
Class I - Raminore Depends		USOS Concentration	
	Share	Gmonth .	Tens UND#
Divid & Revis	42	0.35	学说此
Wyomang	- 54	9.30	\$15,000
Chah	60.	0.91	3 \$10/0
Coloraito	0.9	0.28	
Citier-	03	0.38	
Class 2 - Vein Deposits			7,100
Clam 3 - Lights Deposits		0.03-0.05	1,200
Clare 4 - Phosphate Rock		0.015	
Class 1 - Hicsphate Rock Leederd Zone (Pla.)		0.010	\$4,600
Class 6 - Chatanooga Ihale		0.006	2,537,390
Claim Y - Copper Looch Bolution: Operations		0.0012	\$0,000
Class 8 - Convey Oriente		0.0012-Urananin 0.0010-Thornen	18105 4£105
Classin9 - Dea Water		0.33x10-0	4=10*




#### Solar Power









Icons for the class map.



## Description of Coal




## Description of Oil




# Description of Natural Gas




## Description of Uranium



## Description of Hydroelectricity:



## Description of Solar Electricity:



Description of Wind Power:

Fill in the table with the information you have learned through our class' picture sort. Fill in the primary location that the resource is found. We will continue to add to this box throughout the unit!

	Description	Questions	Location
Oil			
Coal			
Natural			
Gas			
Wind			
Hydro			
Solar			
Nuclear			