Recovery of soil function after drastic disturbance: **Building an "A" horizon**

Jay Norton, Associate Professor and Soils Extension Specialist University of Wyoming


> Pinedale, Wyoming April 30, 2015

Soil survey resources

- Web soil survey
- Soilweb
 - Smartphone app
 - Google layer
 - Internet:

<u>http://casoilresource.lawr.ucdavis.edu/soilweb-apps</u>

Earth's living skin




Performs functions crucial to life

- <u>Nutrient Cycling</u> Soil <u>stores</u>, <u>moderates the release of</u>, <u>and cycles</u> <u>nutrients and other elements</u>. During these biogeochemical processes, analogous to the water cycle, nutrients can be transformed into plant available forms, held in the soil, or even lost to air or water.
- Water Relations Soil regulates the drainage, flow and storage of water and solutes, which includes nitrogen, phosphorus, pesticides, and other nutrients and compounds dissolved in the water. With proper functioning, soil partitions water for groundwater recharge and for use by plants and soil animals.
- <u>Biodiversity and Habitat</u> Soil supports the growth of a variety of plants, animals, and <u>soil microorganisms</u>, usually by providing a diverse physical, chemical, and biological habitat.
- Filtering and Buffering Soil acts as a filter to protect the quality of water, air, and other resources. <u>Toxic compounds or excess</u> <u>nutrients can be degraded or otherwise made unavailable</u> to plants and animals.
- **Physical Stability and Support** Soil has the <u>ability to maintain its</u> porous **structure** to allow passage of air and water, withstand <u>erosive forces, and provide a medium for plant roots</u>. Soils also provide anchoring support for human structures and protect archeological treasures.

See: http://soilquality.org/functions.html NRCS and others

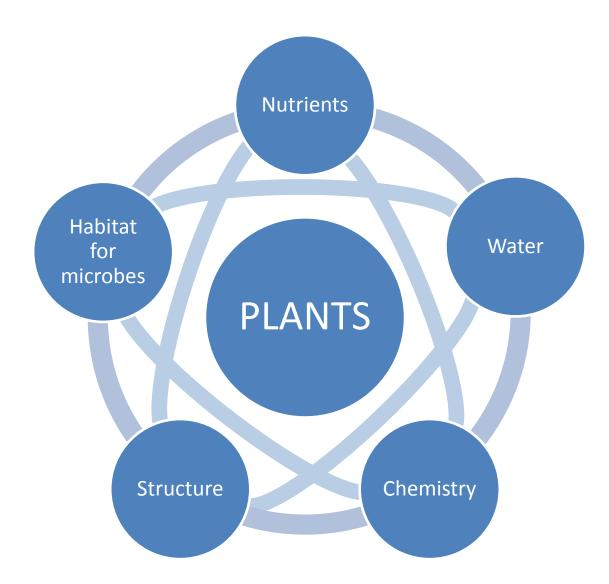
Wyoming is thin-skinned



Thin surface soils support selfsustaining native plant communities

- Nutrients: microbe-mediated cycling;
- Water: must absorb & hold for adequate length of time;
- Habitat for microbes: facilitate nutrient cycling;
- Chemistry: salinity, sodicity, & pH supportive of seedlings and microbial activity;
- **Structure**: prevents crusting, provides habitat, holds moisture.

Interconnected



H Т 0 R P TIME CLIMATE Weathering Temperature RELIEF partly speeds up or Topography depends on slows down PARENT -the slope age: older soils chemical MATERIAL and the are more reactions that direction a The chemical weathered break down, or ORGANISMS landscape than younger weather, rocks Burrowing facesof original ones. Soils in and minerals. In influences unweathered the tropics areas of high growing sunlight hours, rock tend to be old rainfall, more plant roots, temperature, influences because they water drains water runoff, the mineral have not been downward, enzymeerosion, and content of affected by the leaching secreting organic matter soil Parent remixing

build-up.

materials can

underlying

most are

sand, silt, or

clay carried in

elsewhere by

wind or

bedrock, but

be the

effects of

glaciation.

bacteria and

chemically

alter and

physically

mix soils.

fungi


soil layers.

Soil formation

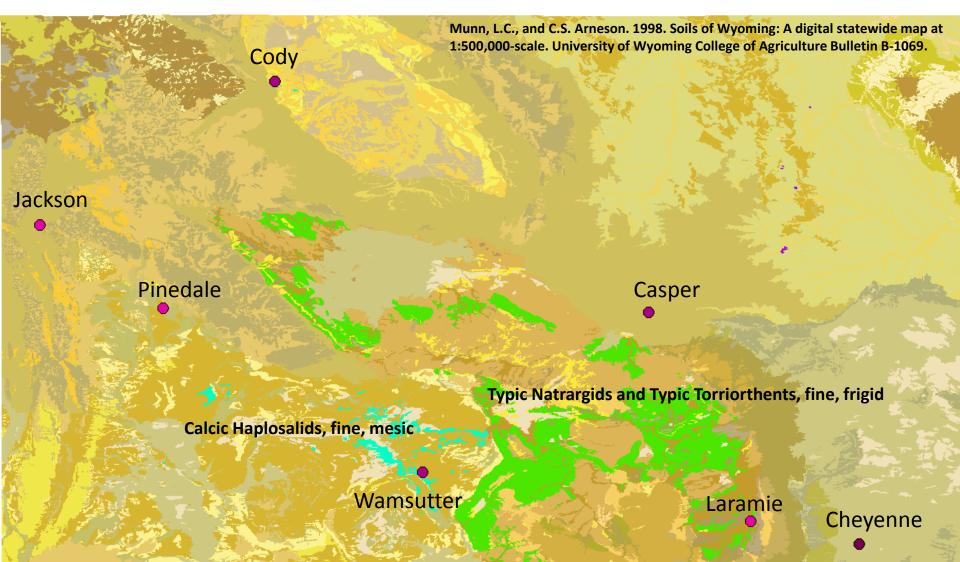
- Expression of LONG-term equilibrium with the environment;
- Resulting SOIL has horizons that support functions;
- Reclamation erases the influence of TIME

How do horizons/morphology perform functions?

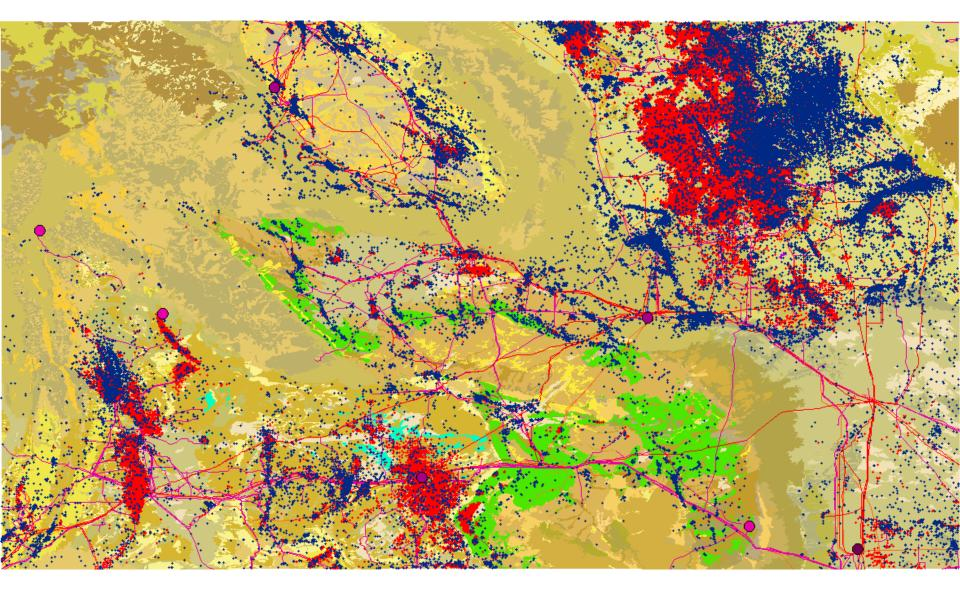
- A horizon: interface with atmosphere:
 - OM accumulation and ELUVIATION;
 - loss of clays, solutes;
 - More OM, coarser texture, lower EC & pH than other horizons;
 - Water infiltration & holding; nutrient cycling (microbes)
 - Germination/establishment;
- B horizon: zone of accumulation of clays and solutes: ILLUVIATION
 - Less OM, coarser texture, higher EC & pH
 - Water holding in finer texture



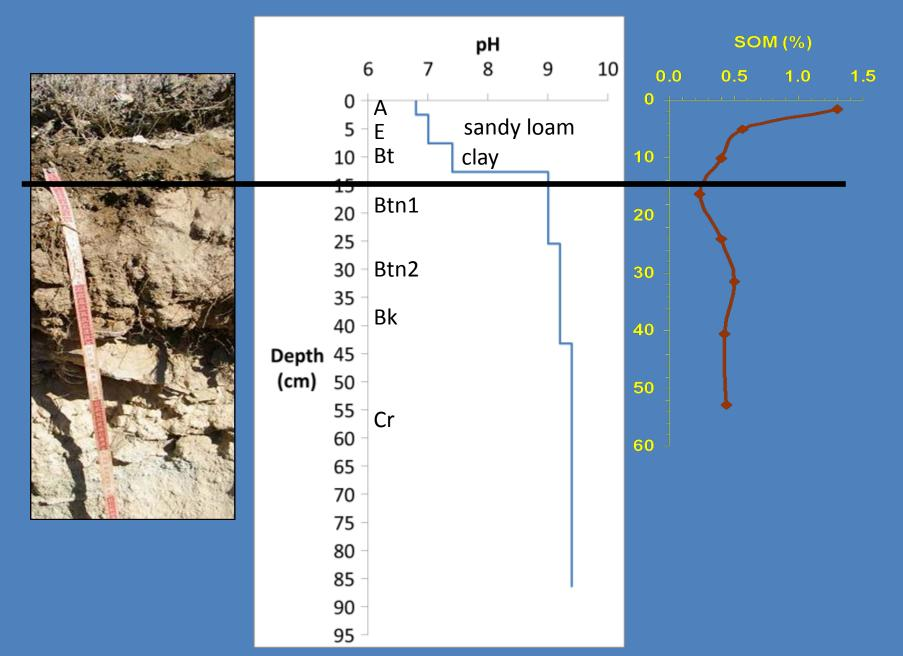
Wyoming Soils



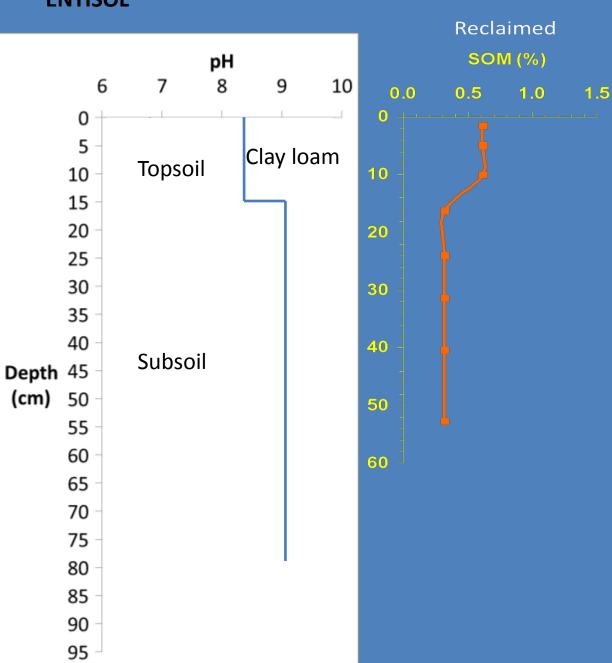
Pipelines + P&A + Active wells



ABSTON FINE, SMECTITIC, FRIGID USTIC NATRARGIDS







ENTISOL

Loss of A horizon reduces already slim chances for germination & establishment

- Lifeless: little SOM to support microbial activity and nutrient cycling;
- Finer: inhibits water infiltration and facilitates evaporation;
- Drier: less OM and fine texture decrease plant-available water;
- Saline: EC > 4; osmotic potential and ion toxicity slow germination;
- Sodic: ESP > 15 disperses aggregates, exacerbating the above.



Rebuilding an A horizon: SOM

- Compost:
 - ~50% SOM;
 - 3 inches of soil = ~1,000,000 pounds;
 - To increase SOM by 1% = 10,000 pounds of SOM;
 - 10,000 lbs SOM ~ 20,000 pounds, or 10 tons of compost;
 - 3 1/3 tons per inch of soil per 1 % SOM increase



Texture: Soil moisture

- Clayey soils have small pores that accept water very slowly;
- Sodium disperses clay, destroying aggregates and further reducing pore size;
- Small pores facilitate capillary rise that carries moisture and solutes (salts) to the surface:
 - Moisture evaporates and soluble salts are deposited;
 - Height of rise is inversely proportional to pore size;
 - improving soil structure



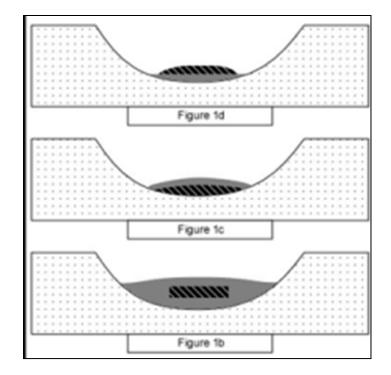
Salinity & sodicity

- Germination even of halophytes is slowed, but:
 - Germination is high when EC is reduced during moist periods.

Physical approaches

- Adding SOM can:
 - "dilute" salinity;
 - Improve water infiltration to move salts downward.
- Mulches reduce evaporation and capillary pull toward surface;
- Sand mulch may be most permanent capillary barrier.
- Capilliary barrier below the seedbed prevents salts from moving to surface.

 Evaluation of sand mulch and caplillary barrier (Seth Cude)





Creating Reclamation Pies

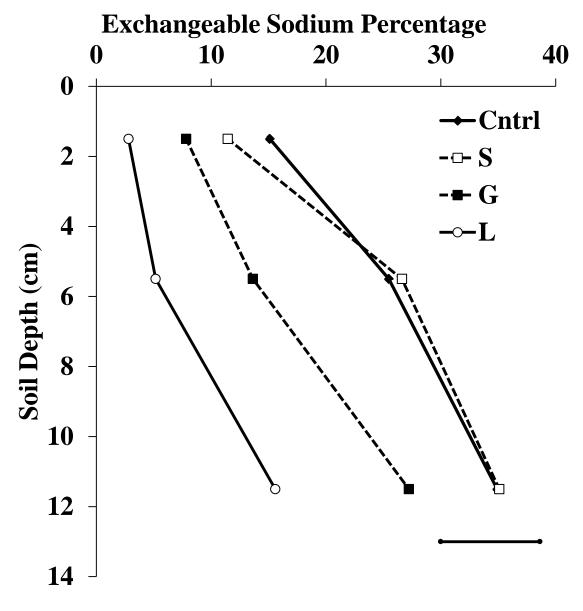


Sand mulch with and without capillary barrier drastically improved germination.

Salinity & sodicity

- Chemical approaches:
 - Displace sodium with Ca, Mg, K to flocculate soil particles
 - In experiment at Wamsutter, Langbeinite (Mg, K SO₄) and gypsum (CaSO4) mobilized sodium and improved soil structure (Samantha Day);
 - Langbeinite was more effective: more soluble than gypsum under low moisture conditions;
 - BUT salinity and osmotic potential increased greatly;
 - Possible that improved structure/infiltration will facilitate lower salinity during moist periods.
 - Also tested elemental S but no effect so far.

- One year after amendment application;
- Initial ESP was 38.6;
- All trts moved sodium;
- L and G most effective:
- 2013: high rainfall year.



S = sulfur; G = gypsum; L = langbeinite

Salinity & sodicity

• Leaching with irrigation water :

– Salinity (EC > 4)

Gives % water needed over saturation ECiw = EC of irrigation water ECse = target EC (e.g., 4) It generally takes ~ ½" of water to saturate one inch of soil;

Example:

If EC of water = 1.5 and EC 4 is the target for the top 2 inches:

<u>1.5</u> = 1.5/18.5 = 0.08, or 8% more than saturation 5(4) - 1.5

To leach top 2 inches of soil:

- 1 inch of water needed to saturate;
- 1.1" needed to leach salts to 2 inches.

One acre inch = 27,154 gallons

- BUT if we have also lost SOM, destroyed the structure, and created a clayey surface, then salts will rapidly wick back to the surface;
- May be most effective in combination with amendment of compost and langbeinite.

Conclusion

The A horizon is very thin on many Wyoming soils but long-term weathering, leaching, and organic matter accumulation make it crucial to self-sustaining desert plant communities.

Since salvaging soil at 2 to 5 cm depths is not feasible, remediation of the thin A horizon is needed to facilitate germination & establishment.