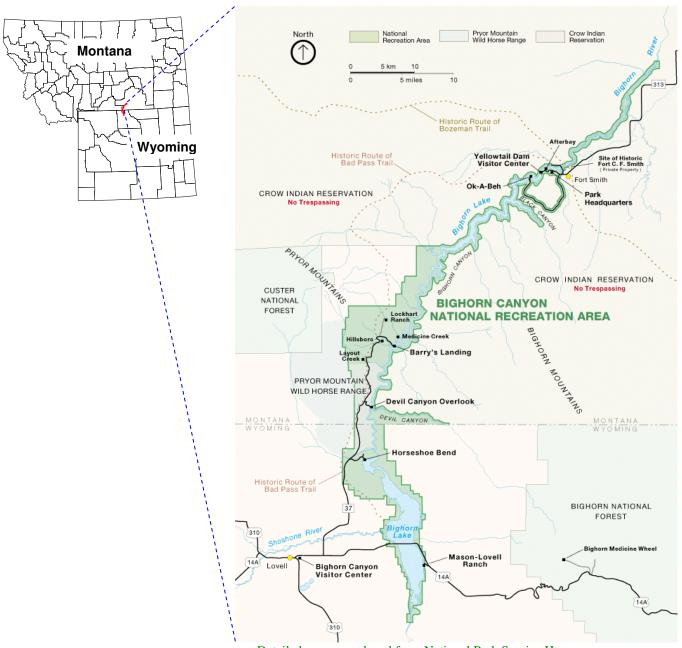
Figures

Figure 1: Map of Bighorn Canyon National Recreation Area.



Detailed map reproduced from National Park Service Homepage (http://www.aqd.nps.gov/grd/parks/bica/maps.htm).

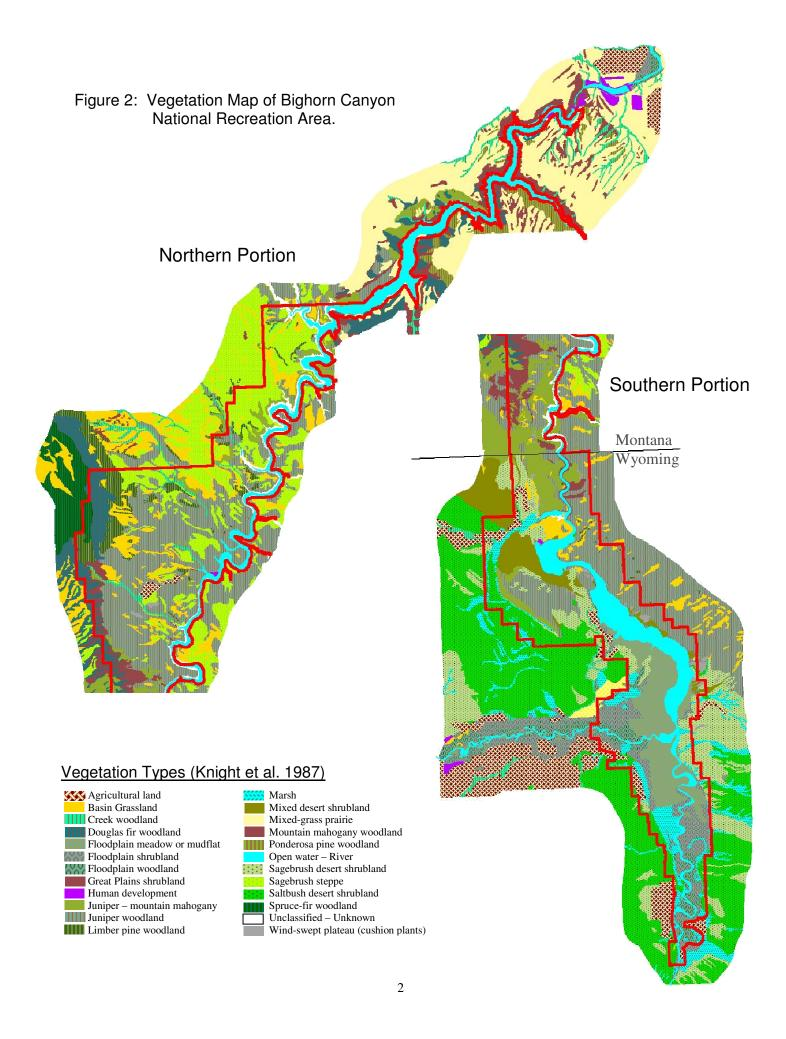


Figure 3: Approximate locations of Anabat II bat detectors placed in and near Bighorn Canyon National Recreation Area in August of 2001.

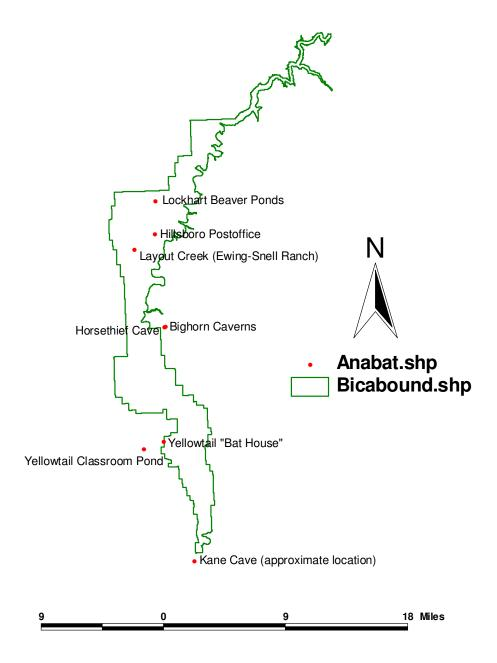


Figure 4: Habitat Suitability Map of Bighorn Canyon National Recreation Area With Respect to Townsend's Big-Eared Bat

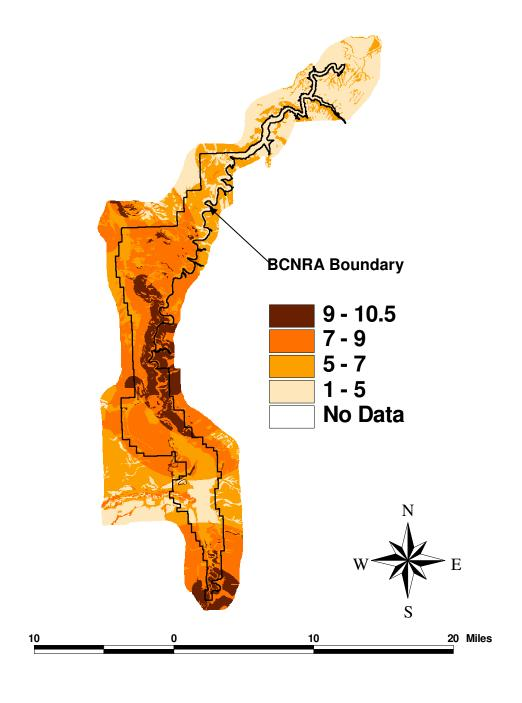


Figure 5: Priority site list for BCNRA bat inventory.

(http://www.aqd.nps.gov/grd/parks/bica/maps.htm).

